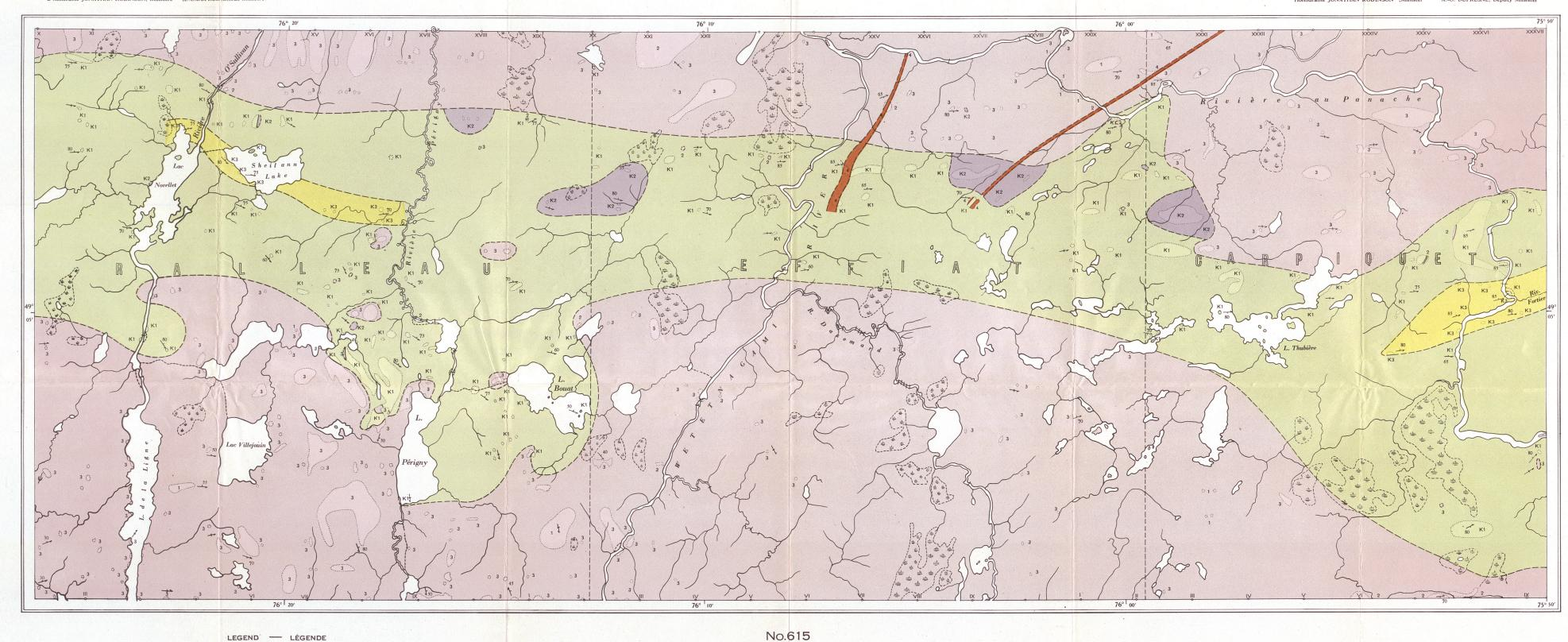

MINISTÈRE DES MINES

DEPARTMENT OF MINES

Honourable JONATHAN ROBINSON , Minister A.-O. DUFRESNE, Deputy Minister





Arpentages du Ministère des Terres et Forêts, Québec.

Géologie par H. W. Fairbairn, 1940.

Relevés aériens du Service de Géologie et de Topographie, Ministère des Mines et des Ressources, Ottawa.

RÉGION DE LA RIVIÈRE WETETNAGAMI

COMTÉ D'ABITIBI-EST


WETETNAGAMI RIVER AREA

ABITIBI-EAST COUNTY



Échelle: 1 mille au pouce ou 1:63,360 Scale: 1 mile to 1 inch or 1:63,360





Drift-covered or unexplored areas

(b) Strike and dip of banding and schistosity: (a) inclined, (b) vertical

Direction et pendage du rubanement et de la schistosité: (a) incliné, (b) vertical

Direction et pendage du rubanement et de la scristosite: (a) incline, (b) vertical

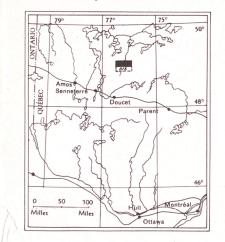
Glacial striae
Stries glaciaires

(a) (b)

Geological boundary: (a) located, (b) assumed
Contact géologique: (a) relevé, (b) présumé

Muskeg Marécage

Rapids, portag



lap compiled and traced by the Maps and Drafting Branch accompany Geological Report No. 28

SOURCES OF INFORMATION:—
Surveys by the Department of Lands and Forests, Quebec.
Aerial Surveys by the Bureau of Geology and Topography,
Department of Mines and Resources, Ottawa.
Geology by H. W. Fairbairn, 1940.